Predicted-Occupancy Grids for Vehicle Safety Applications based on Autoencoders and the Random Forest Algorithm

Parthasarathy Nadarajan, Michael Botsch and Sebastian Sardina

Overview

- Prediction of a probabilistic space-time representation of traffic scenarios termed as the Predicted-Occupancy Grid (POG)
- A hierarchical situation classifier to distinguish the different types of traffic scenarios and to identify the safety-relevant traffic participants
- A set of Random Forests (RFs) for each class of the situation classifier to predict the Predicted-Occupancy Grid (POG)
- The input to the RF is an Augmented Occupancy Grid (AOG)
- Dimensionality reduction on the AOG using the Stacked Denoising Autoencoder (SDA) to improve the performance of the RF

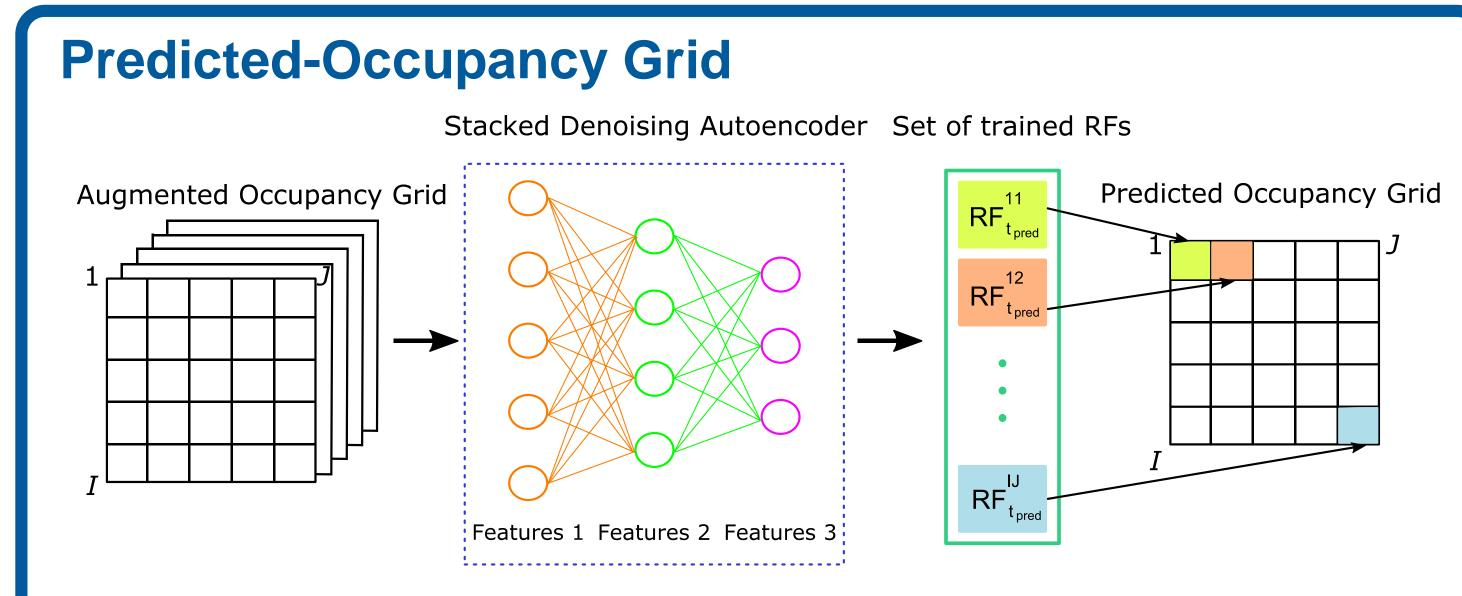


Figure 4: Estimation of Predicted-Occupancy Grid using machine learning

• The RF algorithm maps the low-dimensional input space to the POG

Hierarchical Situation Classifier

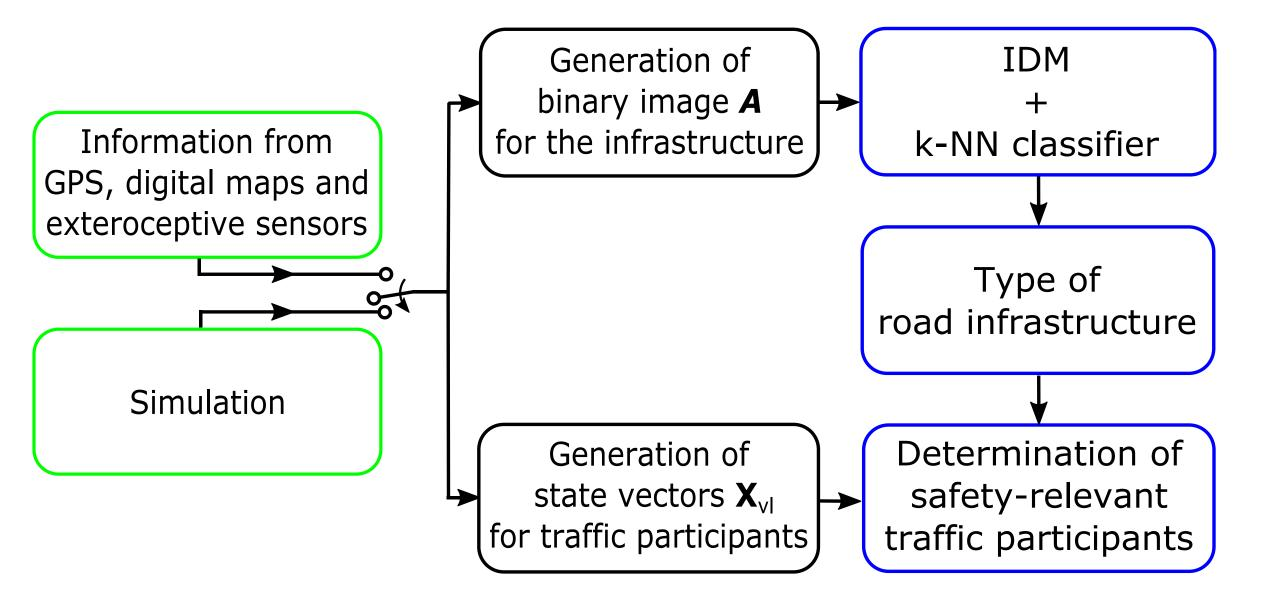


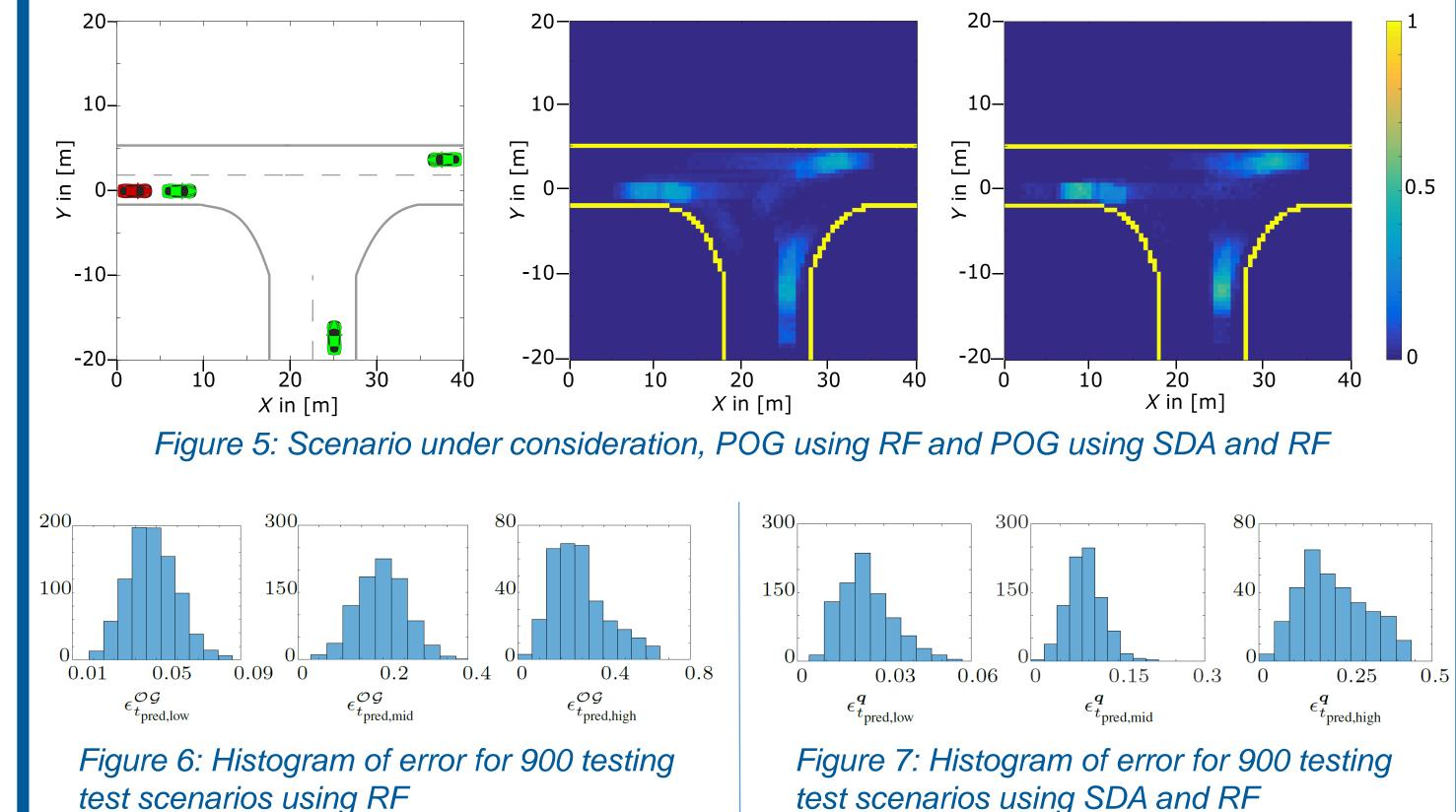
Figure 1: Hierarchical Situation Classifier

- A "Divide and Conquer" approach to identify the different kinds of traffic scenarios and its safety-relevant traffic participants
- The first level of the classifier determines the type of road geometry and it uses the Image Distortion Model (IDM) with k-nearest neighbor (k-NN) classifier
- The second level of the classifier is rule-based and it identifies the safetyrelevant traffic participants
- Simulations are carried out in SUMO and MATLAB to validate the

- Probabilities of each cell in the POG are estimated independently by one RF per cell

Simulation

- Simulations are performed to validate:
- The ability of the SDA to achieve dimensionality reduction on the AOG • The quality of the predicted POGs using the low-dimensional features • A traffic scenario with varying number of traffic participants (maximum 3) is considered
- Number of traffic scenarios for training and testing = 1950 and 900



methodology

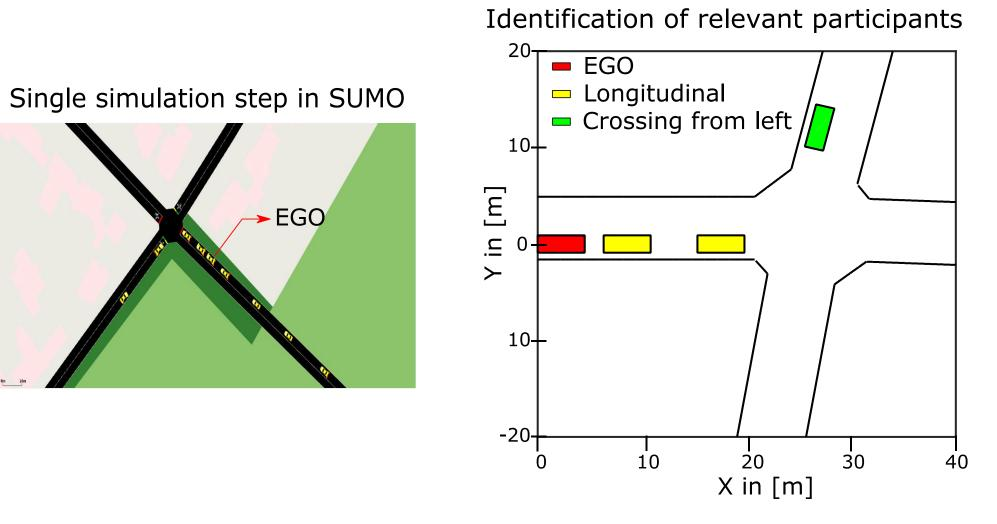


Figure 2: Validation of classifier using SUMO

Augmented Occupancy Grid

- The future behavior of the traffic participants depends on the intention of the drivers and the interaction between them
- The information about the road geometry and the dynamic information about the traffic participants are augmented to the cells of the occupancy grid
- The augmented attributes are the velocity, orientation, longitudinal and lateral acceleration of the vehicle occupying it

test scenarios using RF

- Three error estimates low, mid and high are computed for low, mid and high values of the probability of occupancy
- Experiments with real vehicles are carried out at the outdoor test facility of CARISSMA
- A Local Position Measurement (LPM) system provides the reference state information of the traffic participants



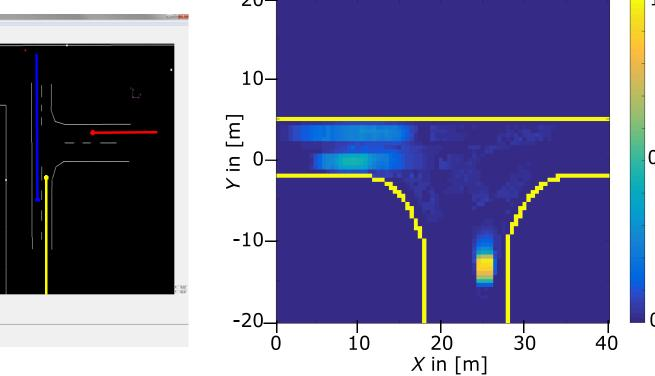
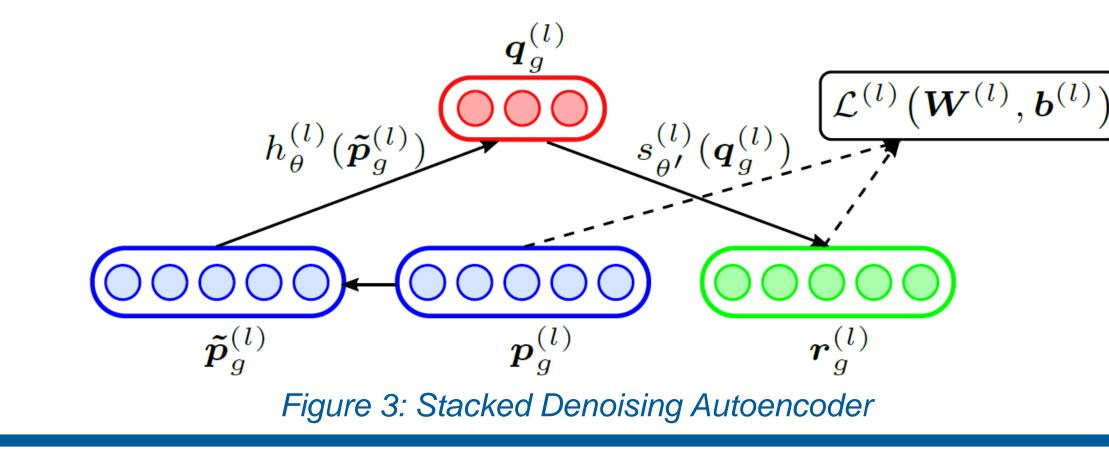


Figure 8: Experiments with real vehicles at the outdoor test facility

Conclusion

 SDA extracts low-dimensional meaningful features from the AOG and this step increases the performance as they remove the noise and the redundant data from the input space



- A methodology for predicting the evolution of different kinds of traffic scenarios is presented
- A hierarchical situation classifier distinguishes the different traffic scenarios based on road geometry and also identifies the safety-relevant traffic participants
- The unsupervised dimensionality reduction using SDA is performed on the AOG
- The low-dimensional features increase the learning and the prediction accuracy of the RFs and also lead to a significant reduction in the training time of the RFs

Parthasarathy Nadarajan Technische Hochschule Ingolstadt, Germany Parthasarathy.Nadarajan@thi.de

Michael Botsch Technische Hochschule Ingolstadt, Germany Michael.Botsch@thi.de

Sebastian Sardina RMIT University, Australia sebastian.sardina@rmit.edu.au



